

PHOTO NO. Approved For Release 2000/08/14 : CIA-RDP78-05867A000200700027-2

COUNTRY USSR / MOSCOW PROVINCE MOSCOW DISTRICT

AREA NO	SUBJECT	SUBJECT	SUBJECT	SUBJECT	SUBJECT	SUBJECT	SUBJECT	SUBJECT
27N	92D	95F	CSH					
M O S C O W			M I L I T A R Y				T A N	
K S	I N	P A R A D E				M A R K I N G		
[O C T	R E V]							

40TH ANNIVERSARY OF BOLSHÉVIK REVOLUTION

25X1A

DATE OF PHOTO	TYPE	QUALITY	CLASS	NO. OF CARDS
7 NOV 57	4	2	4	3

CLASSIFICATION Approved For Release 2000/08/14 : CIA-RDP78-05867A000200700027-2

Approved For Release 2000/08/14 : CIA-RDP78-05867A000200700027-2

PHOTO NO. LOT NO. MAP REFERENCE LATITUDE LONGITUDE

COUNTRY USSR / EUROPEAN RSFSR / MOSCOW OBLAST PROVINCE

AREA NO. SUBJECT SUBJECT SUBJECT SUBJECT SUBJECT SUBJECT SUBJECT SUBJECT

27N 95F C9H 22G 21L  
 M O C W N 2 5 7 - 2 T A N  
 K W I T H T W I N 5 7 M M G U  
 N S A [A A]

ANTI-AIRCRAFT IN PARADE MARKING 40TH ANNIVERSARY OF BOLSHEVIK REVOLUTION

25X1A

DATE OF PHOTO	TYPE	QUALITY	CLASS	NO. OF CARDS
7 NOV	5 7	4 2	4	4

CLASSIFICATION 000 CAPTIONED BY CK

Approved For Release 2000/08/14 : CIA-RDP78-05867A000200700027-2

PHOTO ANALYSIS REPORT

Approved For Release 2000/08/14 : CIA-RDP78-05867A000200700027-2

PHOTO NO.	LOT NO.	MAP REFERENCE	LATITUDE	LONGITUDE										
27N	9JF	C5H	92A	9BL										
AREA NO.	SUBJECT	SUBJECT	SUBJECT	SUBJECT	SUBJECT	SUBJECT	SUBJECT	SUBJECT						
27N	9JF	C5H	92A	9BL										
M	A	B	C	A	W	R	A	C	K	E	T	Q	N	T
R	A	C	K	E	D	V	E	H	I	C	L	E	Q	N
A	R	A	D	E										P
IN PARADE MARKING 40TH ANNIVERSARY OF BOLSHÉVIK REVOLUTION.														
25X1A														
DATE OF PHOTO	TYPE	QUALITY	CLASS	NO. OF CARDS										
7 NOV	5	7	4	2	4	4								
CLASSIFICATION	CAPTIONED BY													
174	CK													

Approved For Release 2000/08/14 : CIA-RDP78-05867A000200700027-2

PHOTO ANALYSIS REPORT

GPO 918791

PHOTO NO. **Approved For Release 2000/08/14 : CIA-RDP78-05867A000200700027-2**

COUNTRY: **USSR / N. EUROPEAN RSFSR / MOSCOW OBLAST**

AREA NO: **27N**

SUBJECT	SUBJECT	SUBJECT	SUBJECT	SUBJECT	SUBJECT	SUBJECT	SUBJECT
<b>92A</b>	<b>9BL</b>	<b>9JF</b>	<b>CSH</b>				
<b>M O S C O W</b>				<b>R O C K E T</b>		<b>O N</b>	<b>T R</b>
<b>A C K E D</b>		<b>V E H I C L E</b>				<b>I N</b>	<b>P A R</b>
<b>A D E M</b>							

MARKING 40TH ANNIVERSARY OF BOLSHEVIK REVOLUTION.  
 INFORMATION FROM MOSCOW INDICATES THAT NOSE IS  
 DESIGNED TO HOUSE ATOMIC WARHEAD. 25X1A

DATE OF PHOTO	TYPE	QUALITY	CLASS	NO. OF CARDS
<b>7 NOV</b>	<b>57</b>	<b>4</b>	<b>2</b>	<b>4</b>

CLASSIFICATION: **TOP SECRET** CAPTIONED BY: **CK**

Approved For Release 2000/08/14 : CIA-RDP78-05867A000200700027-2

PHOTO NO.	LOT NO.	MAP REFERENCE	LATITUDE	LONGITUDE
40331	K 970		55 42 N	25 54 E

COUNTRY: USSR IN EUROPE INKSPR / MOSCOW DISTRICT


AREA NO.	SUBJECT	SUBJECT	SUBJECT	SUBJECT	SUBJECT	SUBJECT	SUBJECT	SUBJECT
27N	919	95F	CSH					

M	O	S	C	W	C	A	N	N	O	N	D	E	S	C	R
1	B	E	D	A	S	S	E	L	F	P	R	O	P	E	L
E	D	A	T	O	M	I	C	A							

ARTILLERY PIECE      CANNON IN PARADE

MARKING 48TH ANNIVERSARY OF BOLSHEVIK REVOLUTION

DATE OF PHOTO	TYPE	QUALITY	CLASS	NO. OF CARDS
7 NOV	57	4	2	4
CLASSIFICATION	CAPTIONED BY			
	CK			



Approved For Release 2000/08/14 : CIA-RDP78-05867A000200700027-2

PHOTO ANALYSIS REPORT

Approved For Release 2009/08/14 : CIA-RDP78-05867A000200700027-2

PHOTO NO	LOT NO	MAP REFERENCE	LATITUDE	LONGITUDE
Approved For Release 2009/08/14 : CIA-RDP78-05867A000200700027-2				
COUNTRY	PROVINCE			
USSR / N. EUROPE / N. RSFSR / MOSCOW OBLEST				
AREA NO	SUBJECT	SUBJECT	SUBJECT	SUBJECT
27N	926	95K	CSH	
M O S C O W			70 - 80	F T
D E D	M I S S I L E			P A R A D
E				
ESTIMATED TO BE 70-80 FEET LONG				
MARKING 40TH ANNIVERSARY OF BOL SHEVIK REVOLUTION.				
25X1A				
DATE OF PHOTO	TYPE	QUALITY	CLASS	NO. OF CARDS
7 NOV	57	4	2	4 3
CLASSIFICATION	CAPTIONED BY			
	CK			
Approved For Release 2009/08/14 : CIA-RDP78-05867A000200700027-2				
PHOTO ANALYSIS REPORT				

PHOTO NO. 2508136 NOT NO. 92333 MAP REFERENCE 14 : CIA-RDP78-05867A000200700027-2 LATITUDE 15° 42' N LONGITUDE 101° 40' E

COUNTRY THAILAND PROVINCE

AREA NO	SUBJECT	SUBJECT	SUBJECT	SUBJECT	SUBJECT	SUBJECT	SUBJECT	SUBJECT	SUBJECT
<u>52</u>	<u>C42</u>								
<u>A</u>	<u>U</u>	<u>T</u>	<u>H</u>	<u>A</u>	<u>Y</u>	<u>A</u>	<u>10</u>	<u>R</u>	<u>0</u>
<u>M</u>	<u>E</u>	<u>R</u>	<u>25</u>	<u>P</u>	<u>A</u>	<u>L</u>	<u>A</u>	<u>C</u>	<u>E</u>
			<u>45</u>				<u>50</u>		

DATE OF PHOTO	TYPE	QUALITY	CLASS	NO. OF CARDS	SOURCE OF PHOTOGRAPH
<u>55</u>	<u>4</u>	<u>2</u>	<u>4</u>	<u>1</u>	<u>25X1A</u>

CLASSIFICATION SECRET CAPTIONED BY CAF  
 Approved For Release 2000/08/14 : CIA-RDP78-05867A000200700027-2  
 FORM NO. 74 USE PREVIOUS EDITIONS PHOTO ANALYSIS REPORT





Approved For Release 2009/08/14 : CIA-RDP78-05867A000200700027-2 B 2 E

PHOTO NO. 1033 LOT NO. 295 MAP REFERENCE LATTITUDE 78-05867A000200700027-2 B 2 E LONGITUDE

COUNTRY THAILAND PROVINCE

AREA NO	SUBJECT	SUBJECT	SUBJECT	SUBJECT	SUBJECT	SUBJECT	SUBJECT	SUBJECT	SUBJECT
5L	C18								
	5		10			15			20
	25		30			35			40
	45		50						

KANQ HAN BURI COUNTY

HOSPITAL

DATE OF PHOTO	TYPE	QUALITY	CLASS	NO. OF CARDS	SOURCE OF PHOTOGRAPH
5 5	4	2	4	1	25X1A

CLASSIFICATION CAPTIONED BY

Approved For Release 2009/08/14 : CIA-RDP78-05867A000200700027-2 B 2 E

PHOTO NO. **Approved For Release 2000/08/14 : CIA-RDP78-05867A000200700027-2** 555

COUNTRY **THAILAND** PROVINCE

AREA NO **5L** SUBJECT **C36** SUBJECT SUBJECT SUBJECT SUBJECT SUBJECT SUBJECT SUBJECT

**B** **A** **N** **G** <sup>5</sup> **S** **A** **E** **N** <sup>10</sup> **H** **O** <sup>15</sup> **W** **E** **E** **K** - <sup>20</sup> **E**

**N** **D** <sup>25</sup> **C** **O** **T** **T** **A** **G** **E** **S** <sup>30</sup> **A** **T** <sup>35</sup> **R** **E** **S** **O** **R** <sup>40</sup>

**T** <sup>45</sup> <sup>50</sup>

DATE OF PHOTO TYPE QUALITY CLASS NO. OF CARDS SOURCE OF PHOTOGRAPH:  
**5 5 4 2 4 1** **25X1A**

CLASSIFICATION CAPTIONED BY





Approved For Release 2000/08/14 : CIA-RDP78-05867A000200700027-2

PHOTO NO.	2000001	LOT NO.		MAP REFERENCE		LATITUDE		LONGITUDE	
Approved For Release 2000/08/14 : CIA-RDP78-05867A000200700027-2									
COUNTRY	THAILAND								
AREA NO.	5L	SUBJECT	C18	SUBJECT		SUBJECT		SUBJECT	
M	E	N	T	A	L	H	O	S	P
T	H	O	M	I	L	E	S	N	O
B	A	N	G	K	O	K			
25X1A									
DATE OF PHOTO	55	TYPE	4	QUALITY	2	CLASS	4	NO. OF CARDS	1
CLASSIFICATION	[REDACTED]								
Approved For Release 2000/08/14 : CIA-RDP78-05867A000200700027-2									
FORM NO. 174	USE PREVIOUS EDITIONS								
PHOTO ANALYSIS REPORT									

PHOTO NO. 208375  
 Approved For Release 2000/08/14 : CIA-RDP78-05867A000200700027-2

COUNTRY THAILAND PROVINCE

AREA NO	SUBJECT	SUBJECT	SUBJECT	SUBJECT	SUBJECT	SUBJECT	SUBJECT	SUBJECT	SUBJECT
5L	P2G	RIF							
L	K	G	S	O	N	R	D	F	R
B	U	R	E	O	B	A	N	G	K

DATE OF PHOTO	TYPE	QUALITY	CLASS	NO. OF CARDS	SOURCE OF PHOTOGRAPH
5 5	4	2	4	2	25X1A

CLASSIFICATION CAPTIONED BY  
 Approved For Release 2000/06/14 : CIA-RDP78-05867A000200700027-2  
 PHOTO ANALYSIS REPORT







PHOTO NO. 2000/08/14 : CIA-RDP78-05867A000200700027-2

LOT NO. 2000/08/14 : CIA-RDP78-05867A000200700027-2

COUNTRY THAILAND PROVINCE

AREA NO	SUBJECT	SUBJECT	SUBJECT	SUBJECT	SUBJECT	SUBJECT	SUBJECT	SUBJECT
5L	C18							
	5	B	10		15	H	20	E
	25	S	30		35	T	40	R.
	45		50					

DATE OF PHOTO	TYPE	QUALITY	CLASS	NO. OF CARDS	SOURCE OF PHOTOGRAPH
	55	4	2	4	1

CLASSIFICATION CAPTIONED BY

Approved For Release 2000/08/14 : CIA-RDP78-05867A000200700027-2 33E

PHOTO NO. 2355 MAP REFERENCE LATITUDE LONGITUDE

COUNTRY THAILAND PROVINCE

AREA NO	SUBJECT	SUBJECT	SUBJECT	SUBJECT	SUBJECT	SUBJECT	SUBJECT	SUBJECT
5L	068	AL7						
A	U	T	H	A	Y	A	10	
B	A	N	G	K	O	K	20	
							30	
							40	
							50	

DATE OF PHOTO	TYPE	QUALITY	CLASS	NO. OF CARDS	SOURCE OF PHOTOGRAPH
55	4	2	4	2	25X1A

CLASSIFICATION CAPTIONED BY CAA

Approved For Release 2000/08/14 : CIA-RDP78-05867A000200700027-2

PHOTO NO. **298** Approved For Release 2000/08/14 : CIA-RDP78-05867A000200700027-2336

COUNTRY **THAILAND** PROVINCE

AREA NO. **5L** SUBJECT **042** SUBJECT SUBJECT SUBJECT SUBJECT SUBJECT SUBJECT SUBJECT

A	Y	U	T	H	A	10	S	U	M	M	E	R	20				
A	A	C	E	25	S	M	A	L	L	30	S	U	M	M	E	R	40
A	V	I	L	45	1	O	N	50									

DATE OF PHOTO: **55** TYPE: **4** QUALITY: **2** CLASS: **4** NO. OF CARDS: **1** SOURCE OF PHOTOGRAPHY: **25X1A**

CLASSIFICATION: **SECRET** CAPTIONED BY: **CAA**

PHOTO NO. **Approved For Release 2000/08/14 : CIA-RDP78-05867A000200700027-2** LATITUDE **05E** LONGITUDE **105E**

COUNTRY **THAILAND** PROVINCE

AREA NO. **5L** SUBJECT **CIJ** SUBJECT SUBJECT SUBJECT SUBJECT SUBJECT SUBJECT SUBJECT

<b>C</b>	<b>H</b>	<b>A</b>	<b>C</b>	<b>H</b>	<b>O</b>	<b>E</b>	<b>G</b>	<b>S</b>	<b>A</b>	<b>O</b>	<b>P</b>	<b>U</b>	<b>B</b>	<b>L</b>	<b>I</b>	<b>C</b>
<b>S</b>	<b>C</b>	<b>H</b>	<b>O</b>	<b>L</b>	<b>I</b>	<b>O</b>	<b>R</b>	<b>G</b>	<b>I</b>	<b>R</b>	<b>L</b>	<b>S</b>				

DATE OF PHOTO	TYPE	QUALITY	CLASS	NO. OF CARDS	SOURCE OF PHOTOGRAPH
<b>55</b>	<b>4</b>	<b>2</b>	<b>4</b>	<b>4</b>	<b>25X1A</b>

PHOTO NO. 88853 Approved For Release 2000/08/14 : CIA-RDP78-05867A000200700027-25 E

MAP REFERENCE A-2533 LATITUDE 15° 25' N LONGITUDE 102° 45' E

COUNTRY THAILAND PROVINCE

AREA NO 5L SUBJECT R1J SUBJECT SUBJECT SUBJECT SUBJECT SUBJECT SUBJECT SUBJECT

5	10	15	20
U H A C H O E ? S A O		P U B L I C	
25	30	35	40
S O H O O L F O R B O Y S			
45	50		

DATE OF PHOTO	TYPE	QUALITY	CLASS	NO. OF CARDS	SOURCE OF PHOTOGRAPH
55	4	2	4	1	25X1A

CLASSIFICATION CAPTIONED BY

Approved For Release 2000/08/14 : CIA-RDP78-05867A000200700027-2

PHOTO NO. 200002 LOT NO. 1-2533 MAP REFERENCE C LATITUDE 17° 42' N LONGITUDE 101° 05' E  
 Approved For Release 2000/08/14 : CIA-RDP78-05867A000200700027-2

COUNTRY THAILAND PROVINCE

AREA NO	SUBJECT	SUBJECT	SUBJECT	SUBJECT	SUBJECT	SUBJECT	SUBJECT	SUBJECT	SUBJECT
<u>5L</u>	<u>COB</u>								
<u>CHACHOE</u>	<u>5</u>	<u>GS</u>	<u>10</u>	<u>SAO</u>		<u>15</u>	<u>UD</u>	<u>S</u>	<u>20</u>
<u>STREET</u>	<u>25</u>		<u>30</u>			<u>15</u>	<u>F</u>		<u>40</u>
	<u>45</u>		<u>50</u>						

DATE OF PHOTO	TYPE	QUALITY	CLASS	NO. OF CARDS	SOURCE OF PHOTOGRAPH
<u>55</u>	<u>A</u>	<u>2</u>	<u>43</u>	<u>1</u>	<u>25X1A</u>

CLASSIFICATION SECRET CAPTIONED BY CAH

PHOTO NO. **Approved For Release 2000/08/14 : CIA-RDP78-05867A000200700027-2** LOT NO. MAP REFERENCE LATITUDE LONGITUDE

COUNTRY **THAILAND** PROVINCE

AREA NO.	SUBJECT	SUBJECT	SUBJECT	SUBJECT	SUBJECT	SUBJECT	SUBJECT	SUBJECT	SUBJECT
5L	068	HL7							
CHAC	5	HOE	5	10	SAO	15	MA	20	INA
NAL	25	TO	30	35	BAN	40	5	KOK	
	45		50						

DATE OF PHOTO	TYPE	QUALITY	CLASS	NO. OF CARDS	SOURCE OF PHOTOGRAPH
55	4	2	4	2	25X1A

CLASSIFICATION **Approved For Release 2000/08/14 : CIA-RDP78-05867A000200700027-2** CAPTIONED BY **CAA**





Approved For Release 2000/08/14 : CIA-RDP78-05867A000200700027-2

PHOTO NO.	LOT NO.	MAP REFERENCE	LATITUDE	LONGITUDE
20050	3-333	13	13	10315
COUNTRY	PROVINCE			
THAILAND				
AREA NO.	SUBJECT	SUBJECT	SUBJECT	SUBJECT
5L	BIR			
BAN ( )	5 K O K	10	15	20
A W N	25 F A	30	35	40
	45	50		
7 IN LEFT SIDE OF CHAN HARAY				
SEEN				
DATE OF PHOTO	TYPE	QUALITY	CLASS	NO. OF CARDS
	55	H 2	B4	1
CLASSIFICATION	CAPTIONED BY			
	C.A.A.			
FORM NO. 174	Approved For Release 2000/08/14 : CIA-RDP78-05867A000200700027-2			
1 Apr 68	USE PREVIOUS EDITIONS			
PHOTO ANALYSIS REPORT				




PHOTO NO. **29835** **Approved For Release 2000/08/14 : CIA-RDP78-05867A000200700027-2** **3E**

COUNTRY **THAILAND** PROVINCE

AREA NO	SUBJECT	SUBJECT	SUBJECT	SUBJECT	SUBJECT	SUBJECT	SUBJECT	SUBJECT
<b>5L</b>	<b>AL7</b>							
<b>H</b>	<b>JUT</b>	<b>THA</b>	<b>LI</b>	<b>A</b>	<b>10</b>	<b>B</b>	<b>A</b>	<b>R</b>
<b>F</b>	<b>F</b>	<b>I</b>	<b>C</b>	<b>25</b>	<b>O</b>	<b>N</b>	<b>R</b>	<b>I</b>
				<b>30</b>			<b>35</b>	<b>40</b>
				<b>45</b>				<b>50</b>

DATE OF PHOTO	TYPE	QUALITY	CLASS	NO. OF CARDS	SOURCE OF PHOTOGRAPH
<b>5 5</b>	<b>4</b>	<b>2</b>	<b>4</b>	<b>1</b>	<b>25X1A</b>

PHOTO NO. **29835** APPROVED FOR RELEASE 2000/08/14 : CIA-RDP78-05867A000200700027-2 **31E**

COUNTRY: **THAILAND** PROVINCE:

AREA NO	SUBJECT	SUBJECT	SUBJECT	SUBJECT	SUBJECT	SUBJECT	SUBJECT	SUBJECT
<b>5L</b>	<b>@12</b>							
	<b>B</b>	<b>A</b>	<b>N</b>	<b>G</b>	<b>K</b>	<b>O</b>	<b>K</b>	<b>@</b>
	<b>F</b>	<b>T</b>	<b>E</b>	<b>M</b>	<b>P</b>	<b>L</b>	<b>E</b>	<b>O</b>
	<b>B</b>	<b>U</b>	<b>D</b>	<b>D</b>	<b>H</b>	<b>A</b>		<b>O</b>
								<b>U</b>
								<b>R</b>
								<b>T</b>
								<b>Y</b>
								<b>A</b>
								<b>R</b>
								<b>D</b>
								<b>O</b>

DATE OF PHOTO	TYPE	QUALITY	CLASS	NO. OF CARDS	SOURCE OR PHOTOGRAPH
	<b>55</b>	<b>4</b>	<b>2</b>	<b>1</b>	<b>25X1A</b>

PHOTO NO. **200358** LOT NO. **232** MAP REFERENCE **232** LATITUDE **15** LONGITUDE **101**  
**Approved For Release 2000/08/14 : CIA-RDP78-05867A000200700027-230**

COUNTRY **THAILAND** PROVINCE

AIRPA NO. **5L** SUBJECT **C18** SUBJECT SUBJECT SUBJECT SUBJECT SUBJECT SUBJECT SUBJECT

<b>D</b>	<b>A</b>	<b>N</b>	<b>3</b>	<b>5</b>	<b>K</b>	<b>O</b>	<b>K</b>	<b>10</b>	<b>S</b>	<b>H</b>	<b>O</b>	<b>O</b>	<b>15</b>	<b>L</b>	<b>O</b>	<b>F</b>	<b>20</b>	<b>P</b>
<b>U</b>	<b>B</b>	<b>L</b>	<b>1</b>	<b>25</b>	<b>C</b>	<b>H</b>	<b>E</b>	<b>30</b>	<b>A</b>	<b>L</b>	<b>T</b>	<b>H</b>	<b>35</b>	<b>O</b>	<b>N</b>	<b>R</b>	<b>40</b>	<b>A</b>
<b>V</b>	<b>I</b>	<b>T</b>	<b>H</b>	<b>45</b>	<b>I</b>	<b>R</b>	<b>O</b>	<b>50</b>	<b>A</b>	<b>D</b>								

25X1A

DATE OF PHOTO	TYPE	QUALITY	CLASS	NO. OF CARDS	SOURCE OF PHOTOGRAPH
<b>5</b>	<b>5</b>	<b>4</b>	<b>2</b>	<b>1</b>	

CLASSIFICATION **SECRET** CAPTIONED BY **CA**

Approved For Release 2000/08/14 : CIA-RDP78-05867A000200700027-2

PHOTO NO. 20000814 MAP REFERENCE LATITUDE LONGITUDE

COUNTRY THAILAND PROVINCE

AREA NO. 5L SUBJECT CIB SUBJECT SUBJECT SUBJECT SUBJECT SUBJECT SUBJECT

B A N G K O K C H U L A L O N G K O

R N H O S P I T A L F R P A T H O

L O G Y D E P T

25X1A

DATE OF PHOTO	TYPE	QUALITY	CLASS	NO. OF CARDS	SOURCE OF PHOTOGRAPH
55	L	2	4	1	

CLASSIFICATION CAPTIONED BY

Approved For Release 2000/08/14 : CIA-RDP78-05867A000200700027-2

Approved For Release 2000/08/14 : CIA-RDP78-05867A000200700027-2

PHOTO NO. *55* LOT NO. *55* MAP REFERENCE *55* LATITUDE *13 31 E* LONGITUDE *101 31 E*

COUNTRY *THAILAND* PROVINCE

AREA NO	SUBJECT	SUBJECT	SUBJECT	SUBJECT	SUBJECT	SUBJECT	SUBJECT	SUBJECT
<i>5L</i>	<i>@18</i>	<i>D62</i>						
<i>DANANG</i>	<i>KOK</i>		<i>10</i>	<i>CHULALONGKORN</i>	<i>15</i>		<i>20</i>	
<i>RN</i>	<i>HOSPITAL</i>		<i>30</i>	<i>PATHOLO</i>	<i>35</i>		<i>40</i>	
<i>GY</i>	<i>DEPT</i>		<i>50</i>					

25X1A

DATE OF PHOTO	TYPE	QUALITY	CLASS	NO. OF CARDS	SOURCE OF PHOTOGRAPH
	<i>55</i>	<i>H</i>	<i>2</i>	<i>4</i>	<i>2</i>

CLASSIFICATION *Secret* CAPTIONED BY *CAA*  
 FORM NO. 174 1 Apr 50 USE PREVIOUS EDITIONS  
 Approved For Release 2000/08/14 : CIA-RDP78-05867A000200700027-2  
 PHOTO ANALYSIS REPORT  
 GPO 518791

PHOTO NO. **Approved For Release 2000/08/14 : CIA-RDP78-05867A000200700027-2** LIST NO. **29015** MAP REFERENCE **B 2353** LATITUDE **15** LONGITUDE **101 E**

COUNTRY **THAILAND** PROVINCE

AREA NO.	SUBJECT	SUBJECT	SUBJECT	SUBJECT	SUBJECT	SUBJECT	SUBJECT	SUBJECT
<b>5L</b>	<b>C18</b>							
<b>BANGKOK</b>			<b>10</b>	<b>SIRIRAJ</b>	<b>15</b>	<b>HOS</b>		<b>20</b>
<b>PITAL</b>		<b>FR</b>	<b>30</b>	<b>CANAL</b>	<b>35</b>	<b>F</b>		<b>40</b>
			<b>45</b>					<b>50</b>

DATE OF PHOTO: **554** TYPE: **2** QUALITY: **4** CLASS: **1** NO. OF CARDS: **1** SOURCE OF PHOTOGRAPH: **25X1A**

CLASSIFICATION: **Approved For Release 2000/08/14 : CIA-RDP78-05867A000200700027-2** CAPTIONED BY: **[Signature]**

FORM NO. 174 USE PREVIOUS EDITIONS PHOTO ANALYSIS REPORT GPO 912791

Approved For Release 2000/08/14 : CIA-RDP78-05867A000200700027-2

PHOTO NO. 29863	LOT NO.	MAP REFERENCE	LATITUDE	LONGITUDE
COUNTRY BULGARIA	PROVINCE			
AREA NO. 20M	SUBJECT AL4	SUBJECT	SUBJECT	SUBJECT
\$ \$	V A	\$ I L	<sup>10</sup> L E V \$ K <sup>15</sup> I	U N D E <sup>20</sup> E
R W A Y	<sup>25</sup> I N	<sup>30</sup> U E Z	<sup>35</sup> C A N A L	<sup>40</sup>
	<sup>45</sup>	<sup>50</sup>		
25X1A				
DATE OF PHOTO	TYPE	QUALITY	CLASS	NO. OF CARDS
EARLY JULY	5 7	4 2	B	1
CLASSIFICATION	CAPTIONED BY			
Approved For Release 2000/08/14 : CIA-RDP78-05867A000200700027-2				
FORM NO. 1	ANALYSIS REPORT			CRP 81878.5



Approved For Release 2000/08/14 : CIA-RDP78-05867A000200700027-2

PHOTO NO. **A000007** LOT NO. **2** MAP REFERENCE **2000/08/14** LATITUDE **P78-05867A000200700027-2** LONGITUDE

COUNTRY **USSR** PROVINCE

AREA NO **N** SUBJECT **74** SUBJECT SUBJECT SUBJECT SUBJECT SUBJECT SUBJECT SUBJECT

**\$\$** **M I K H A I L K U T U Z O V**

**A T M O O R I N G B U O Y I N**

**U E Z C A N A L**

**\$\$ = STEAM SHIP**

25X1A

DATE OF PHOTO	TYPE	QUALITY	CLASS	NO. OF CARDS
EARLY JULY	574	2	B	1

CLASSIFICATION **SECRET/NOFORN/CONT. CONFIDENTIAL** CAPTIONED BY **[Redacted]**

Approved For Release 2000/08/14 : CIA-RDP78-05867A000200700027-2

200805 Approved For Release 2000/08/14 : CIA-RDP78-05867A000200700027-2

PHOTO NO.	LOT NO.	MAP REFERENCE	LATITUDE	LONGITUDE
-----------	---------	---------------	----------	-----------

COUNTRY	PROVINCE
---------	----------

USSR

AREA NO	SUBJECT	SUBJECT	SUBJECT	SUBJECT	SUBJECT	SUBJECT	SUBJECT	SUBJECT
---------	---------	---------	---------	---------	---------	---------	---------	---------

N

9D4

5	A	I	L	5	I	N	6	10	H	I	P	15	T	O	V	A	R	20	I
---	---	---	---	---	---	---	---	----	---	---	---	----	---	---	---	---	---	----	---

25	H	C	H	25	I	N	30	S	U	E	Z	35	C	A	N	A	L	40
----	---	---	---	----	---	---	----	---	---	---	---	----	---	---	---	---	---	----

45				50														
----	--	--	--	----	--	--	--	--	--	--	--	--	--	--	--	--	--	--

25X1A

DATE OF PHOTO	TYPE	QUALITY	CLASS	NO. OF CARDS	SOURCE
---------------	------	---------	-------	--------------	--------

EARLY JULY

5

7

4

2

B

1

CLASSIFICATION	CAPTIONED BY
----------------	--------------

Approved For Release 2000/08/14 : CIA-RDP78-05867A000200700027-2

Approved For Release 2000/08/14 : CIA-RDP78-05867A000200700027-2

PHOTO NO.	LOT NO.	MAP REFERENCE	LATITUDE	LONGITUDE
Approved For Release 2000/08/14 : CIA-RDP78-05867A000200700027-2				
COUNTRY	PROVINCE			
Vietnam	Cochinchine			
AREA 123	SUBJECT	SUBJECT	SUBJECT	SUBJECT
321	C62	C6B		
5	10	15	20	
CHOLON	"GRAND	MARCHE		
25	30	35	40	
[AIR	VIEW]			
45	50			

DATE OF PHOTO	TYPE	QUALITY	CLASS	NO. OF CARDS	SOURCE OF PHOTOGRAPH
	6	2	4	2	Cholon #1788
CLASSIFICATION	CAPTIONED BY				
OUA	S				p. 13



PHOTO NO. 200003 200003 R 38 38 APPROVED FOR RELEASE 2000/08/14 : CIA-RDP78-05867A000200700027-2

COUNTRY Vietnam PROVINCE Cochinchina

AREA NO	SUBJECT	SUBJECT	SUBJECT	SUBJECT	SUBJECT	SUBJECT	SUBJECT	SUBJECT
<u>32L</u>	<u>CSD</u>							
<u>CHOLON</u>			<u>GAME</u>		<u>OF</u>		<u>MAHJ</u>	
<u>ONG</u>								

DATE OF PHOTO	TYPE	QUALITY	CLASS	NO. OF CARDS	SOURCE OF PHOTOGRAPH
	<u>2</u>	<u>2</u>	<u>4</u>	<u>1</u>	<u>Cholon # 1788</u>
					<u>p. 27</u>

Approved For Release 2000/08/14 : CIA-RDP78-05867A000200700027-2

PHOTO NO. *A 3738* MAP REFERENCE *C* GRID COORDINATES *10 45N 106 39E*

COUNTRY *Vietnam* PROVINCE *Cochinchine*

AREA NO	SUBJECT	SUBJECT	SUBJECT	SUBJECT	SUBJECT	SUBJECT	SUBJECT	SUBJECT
<i>32L</i>	<i>C62</i>	<i>AL7</i>	<i>ALA</i>					
<i>CHOLON</i>	<sup>5</sup>		<sup>10</sup> <i>AIR</i>	<sup>15</sup> <i>VIEW</i>	<sup>20</sup> <i>OF</i>			
<i>CITY</i>	<sup>25</sup>	<i>AND</i>	<sup>30</sup> <i>RIVER</i>	<sup>35</sup> <i>RIVER</i>				<sup>40</sup>
	<sup>45</sup>		<sup>50</sup>					

DATE OF PHOTO	TYPE	QUALITY	CLASS	NO. OF CARDS	SOURCE OF PHOTOGRAPH
<i>---</i>	<i>6</i>	<i>2</i>	<i>4</i>	<i>3</i>	<i>Cholon #1788</i> <i>p. 6</i>

Approved For Release 2000/08/14 : CIA-RDP78-05867A000200700027-2

PHOTO NO. 00000000 LOT NO. MAP REFERENCE LATITUDE LONGITUDE

COUNTRY ~~Sweden~~ PROVINCE

AREA NO.	SUBJECT	SUBJECT	SUBJECT	SUBJECT	SUBJECT	SUBJECT	SUBJECT	SUBJECT
4113	U-29	IEG	AES					
15	U-29							
25	U-29							
35	U-29							
45	U-29							
55	U-29							

25X1A

DATE OF PHOTO	TYPE	QUALITY	CLASS	NO. OF CARDS	SOURCE OF PHOTOGRAPH
	2	1	4	2	

CLASSIFICATION CAPTIONED BY

Approved For Release 2000/08/14 : CIA-RDP78-05867A000200700027-2

**25X6**

**Approved For Release 2000/08/14 : CIA-RDP78-05867A000200700027-2**

**Next 2 Page(s) In Document Exempt**

**Approved For Release 2000/08/14 : CIA-RDP78-05867A000200700027-2**





Approved For Release 2000/08/14 : CIA-RDP78-05867A000200700027-2

PHOTO NO	LOT NO	MAG REFERENCE	LATITUDE	LONGITUDE
	T 4796	India & Pak	11 25 N	79 30 E
COUNTRY	PROVINCE			
India	MADRAS			
AREA NO	SUBJECT	SUBJECT	SUBJECT	SUBJECT
215U	AHV	ASD		
	5	10	15	20
\$	H A T	I A T O P E	R E G U L A T O	
	25	30	35	40
R	A C R O \$ \$	V E L L A R	R I V E	
	45	50		
R				

in South Arcot district. Built by British.

DATE OF PHOTO	TYPE	QUALITY	CLASS	NO. OF CARDS	SOURCE OF PHOTOGRAPH
	4	2	4	2	Bhagiroth, July 56 p 89

Approved For Release 2000/08/14 : CIA-RDP78-05867A000200700027-2

Approved For Release 2000/08/14 : CIA-RDP78-05867A000200700027-2

PHOTO NO. 215U LOT NO. 3779 MAP REFERENCE C LATITUDE 11° 12' N LONGITUDE 78° 27' E

COUNTRY India PROVINCE Madras

AREA NO	SUBJECT	SUBJECT	SUBJECT	SUBJECT	SUBJECT	SUBJECT	SUBJECT	SUBJECT	SUBJECT
<u>215U</u>	<u>AJD</u>	<u>AHV</u>							
<u>METTUR</u>	<sup>5</sup> <u>DAM</u>	<sup>10</sup> <u>DAM</u>	<sup>15</sup> <u>ACRO</u>	<sup>20</sup>					
<u>CAUVER</u>	<sup>25</sup> <u>RIVER</u>	<sup>30</sup>	<sup>35</sup>	<sup>40</sup>					
<u>SALEM</u>	<sup>45</sup> <u>DEST</u>	<sup>50</sup>							

RICT.

DATE OF PHOTO	TYPE	QUALITY	CLASS	NO. OF CARDS	SOURCE OF PHOTOGRAPH
<u>—</u>	<u>4</u>	<u>2</u>	<u>4</u>	<u>2</u>	<u>Bhagiratha, July 56</u> <u>p-90</u>

CLASSIFICATION SECRET CAPTIONED BY 5  
 Approved For Release 2000/08/14 : CIA-RDP78-05867A000200700027-2

Approved For Release 2000/08/14 : CIA-RDP78-05867A000200700027-2

PHOTO NO. 296870 REFERENCE 39799 LATITUDE 11° 00' N LONGITUDE 77° 00' E

COUNTRY India PROVINCE Madras

AREA NO.	SUBJECT	SUBJECT	SUBJECT	SUBJECT	SUBJECT	SUBJECT	SUBJECT
215U	ATD	AHV					
MALAMPUZHA				IRRIGATION			
N DAM				FRONT VIEW			
DAM							

DATE OF PHOTO	TYPE	QUALITY	CLASS	NO. OF CARDS	SOURCE OF PHOTOGRAPH
—	4	2	4	2	Bhagiratha, July 56

Approved For Release 2000/08/14 : CIA-RDP78-05867A000200700027-2



Approved For Release 2000/08/14 : CIA-RDP78-05867A000200700027-2

PHOTO NO.	LOT NO.	MAP REFERENCE	LATITUDE	LONGITUDE
Approved For Release 2000/08/14 : CIA-RDP78-05867A000200700027-2				
COUNTRY		PROVINCE		
INDIA		MADRAS		
AREA NO	SUBJECT	SUBJECT	SUBJECT	SUBJECT
215U	AHV	AJD	A42	
[MAP	5 OF]	10 IRRIGATION	15	20 \$ I
TE\$	25 IN	30 MADRA\$	35 \$ITATE.	40
	45	50		
DATE OF PHOTO		TYPE	QUALITY	CLASS
—		0	2	4
				3
CLASSIFICATION		SOURCE OF PHOTOGRAPH		
		Bhogueth, July 56		
		#93		
		CAPTIONED BY		
		CUD		

Approved For Release 2000/08/14 : CIA-RDP78-05867A000200700027-2

PHOTO ANALYSIS REPORT

PHOTO NO. 298300  
 MAP REFERENCE 78 216  
 APPROVED FOR RELEASE 2000/08/14 CIA-RDP78-05867A000200700027-2

COUNTRY India PROVINCE Uttar Pradesh

AREA NO	145U	SUBJECT	AHV	SUBJECT	AJD	SUBJECT		SUBJECT		SUBJECT		SUBJECT	
	RAJGHAT				NARAUWA					HEA			
	DWORKS				OF					LOWER			GANG
	ACANAL												

DATE OF PHOTO	TYPE	QUALITY	CLASS	NO. OF CARDS
	4	2	4	2

CLASSIFICATION  
 CAPTIONED BY

SOURCE OF PHOTOGRAPH  
 Bhagwati, July 56  
 p. 97

Approved For Release 2000/08/14 : CIA-RDP78-05867A000200700027-2

PHOTO NO. 298000

COUNTRY India PROVINCE Uttar Pradesh

AREA NO 145U SUBJECT AHV

MAP	5	LOWER	10	GANGA	15	20
ANAL	25	SYSTEM	30		35	40
	45		50			

DATE OF PHOTO

TYPE	QUALITY	CLASS	NO. OF CARDS	SOURCE OF PHOTOGRAPH
0	2	4	1	Bhagwanth July 56 p. 98

CLASSIFICATION

Approved For Release 2000/08/14 : CIA-RDP78-05867A000200700027-2

PHOTO ANALYSIS REPORT

GPO 918791





PHOTO NO. 298 Approved For Release 2000/08/14 : CIA-RDP78-05867A000200700027-2

COUNTRY	India		PROVINCE	MADRAS			
AREA NO	215U	SUBJECT	AHV	AH\$			
	MADRAS		(NR)		10	MAIN	LABO
	RATORY		OF		30	IRRI	GATION
	RESEARCH		(N)		50		

Station at Poondi, 37 miles NW of city.

DATE OF PHOTO	TYPE	QUALITY	CLASS	NO. OF CARDS	SOURCE OF PHOTOGRAPH
	4	3	4	2	Bhagirath, July 57
					# 104

Approved For Release 2000/08/14 : CIA-RDP78-05867A000200700027-2

PHOTO NO.	LOT NO.	MAP REFERENCE	LATITUDE	LONGITUDE
Approved For Release 2000/08/14 : CIA-RDP78-05867A000200700027-2				
COUNTRY	INDIA			
PROVINCE	MADRAS			
AREA NO.	SUBJECT	SUBJECT	SUBJECT	SUBJECT
215U	AJD	AJC	AHU	A42
MADRAS	(NR)		POOND	INDIA
MADRAS	RESERVOIR			CITY
Y WATER]				ACROSS
Kudathalaiyur River. Drinking water for city and power for Poondi research station. About 37 miles NW of city.				
DATE OF PHOTO	TYPE	QUALITY	CLASS	NO. OF CARDS
	4	3	4	4
SOURCE OF PHOTOGRAPH				
Bhagirath, July 57				
# 105				
top right				
CLASSIFICATION	AW			
Approved For Release 2000/08/14 : CIA-RDP78-05867A000200700027-2				
FORM NO. 576 USE PREVIOUS EDITIONS				
PHOTO ANALYSIS REPORT				

PHOTO NO. 298  
 Approved For Release 2000/08/14 : CIA-RDP78-05867A000200700027-2  
 MAP REFERENCE 34774  
 LATITUDE 173  
 LONGITUDE

COUNTRY	India		PROVINCE	Madras											
AREA NO	215U	SUBJECT	AHV	SUBJECT	AJD	SUBJECT	AH\$	SUBJECT		SUBJECT		SUBJECT		SUBJECT	
	MADRAS		OBJECTS		(NR)		10		MAP		15		OF		20
							30				35				40
							50								
							10								

DATE OF PHOTO	TYPE	QUALITY	CLASS	NO. OF CARDS	SOURCE OF PHOTOGRAPH
	00	2.	4	3	Bhagirth, July 57 p106

CLASSIFICATION Approved For Release 2000/08/14 : CIA-RDP78-05867A000200700027-2

PHOTO NO. <b>29885</b>		APPROVED FOR RELEASE 2000/08/14		CIA-RDP78-05867A000200700027-2		MAP REFERENCE		LATITUDE		LONGITUDE	
COUNTRY <b>India</b>				PROVINCE <b>Punjab</b>							
AREA NO. <b>455U</b>		SUBJECT <b>A4C</b>	SUBJECT <b>A42</b>	SUBJECT	SUBJECT	SUBJECT	SUBJECT	SUBJECT	SUBJECT	SUBJECT	SUBJECT
<b>KOTLA</b>		<b>POWER</b>		<b>STATION</b>							
<b>IN</b>		<b>BHAKRA</b>		<b>-NANGAL</b>		<b>STY</b>					
<b>STEM</b>											
DATE OF PHOTO		TYPE	QUALITY	CLASS	NO. OF CARDS	SOURCE OF PHOTOGRAPH					
		<b>4</b>	<b>3</b>	<b>4</b>	<b>2</b>	<b>Bagiath, July 56</b>					
						<b>p. 110</b>					
CLASSIFICATION		CAPTIONED BY									
APPROVED FOR RELEASE 2000/08/14		CIA-RDP78-05867A000200700027-2									
PHOTO ANALYSIS REPORT											

**25X6**

**Approved For Release 2000/08/14 : CIA-RDP78-05867A000200700027-2**

**Approved For Release 2000/08/14 : CIA-RDP78-05867A000200700027-2**







**25X6**

**Approved For Release 2000/08/14 : CIA-RDP78-05867A000200700027-2**

**Approved For Release 2000/08/14 : CIA-RDP78-05867A000200700027-2**









**25X6**

**Approved For Release 2000/08/14 : CIA-RDP78-05867A000200700027-2**

**Next 1 Page(s) In Document Exempt**

**Approved For Release 2000/08/14 : CIA-RDP78-05867A000200700027-2**



Approved For Release 2000/08/14 : CIA-RDP78-05867A000200700027-2

PHOTO NO. 840, LOT NO. 115, MAP REFERENCE 18 310, LATITUDE 18 310, LONGITUDE 76 02 2

COUNTRY: DOMINICAN REPUBLIC

AREA NO.	SUBJECT	SUBJECT	SUBJECT	SUBJECT	SUBJECT	SUBJECT	SUBJECT	SUBJECT
13E	CBJ	CBR	AD	ASR				
MICHA	25	25	10	10	15	15	20	20
FUN	25	25	30	30	35	35	40	40
OLE	5	5	5	5				

DATE OF PHOTO	TYPE	QUALITY	CLASS	NO. OF CARDS	NO. OF PHOTOGRAPHS
JAN 51	H	2	2	4	25X4A

CLASSIFICATION: CONF  
 CAPTIONED BY: VCN  
 Approved For Release 2000/08/14 : CIA-RDP78-05867A000200700027-2



Approved For Release 2000/08/14 : CIA-RDP78-05867A000200700027-2 W

PHOTO NO. 2004  
 MAP REFERENCE  
 LATITUDE  
 LONGITUDE  
 COUNTRY DOMINICAN REPUBLIC

AREA NO	SUBJECT	SUBJECT	SUBJECT	SUBJECT	SUBJECT	SUBJECT	SUBJECT
10E	222	C62					
MICHAEL			WAT			FRONT	
LOU			LONG			BACK	

25X1A

DATE OF PHOTO	TYPE	QUALITY	CLASS	NO. OF CARDS	SOURCE OF PHOTOGRAPH
SAN 51	H 2	2	2	2	

**25X6**

**Approved For Release 2000/08/14 : CIA-RDP78-05867A000200700027-2**

**Approved For Release 2000/08/14 : CIA-RDP78-05867A000200700027-2**

Approved For Release 2000/08/14 : CIA-RDP78-05867A000200700027-2

PHOTO NO: 258403  
 MAP REFERENCE: K-4059  
 LATITUDE: 48 30 N  
 LONGITUDE: 142 20 E

COUNTRY: USSR / ASIATIC RSFSR / KHABAROVSK KRAY

AREA NO	SUBJECT	SUBJECT	SUBJECT	SUBJECT	SUBJECT	SUBJECT	SUBJECT	SUBJECT
49N	D36	AKG						
K	H	A	B	A	R	Q	V	§
B	E	R	I	A	N	R	R	B
R	I	D	G	E	A	C	P.	
B	§	§	A	M	U	R	R	

25X1C

DATE OF PHOTO	TYPE	QUALITY	CLASS	NO. OF CARDS
	4	2	3	2

CLASSIFICATION: CONF  
 CAPTIONED BY: ER

Approved For Release 2000/08/14 : CIA-RDP78-05867A000200700027-2

Approved For Release 2000/08/14 : CIA-RDP78-05867A000200700027-2

PHOTO NO. 208404 K-4057 MAP REFERENCE LATITUDE 52° 05' 00" N LONGITUDE 52° 27' 00" E

COUNTRY USSR / ASIATIC RSFSR / KHABAROVSK KRAY PROVINCE

AREA NO.	SUBJECT	SUBJECT	SUBJECT	SUBJECT	SUBJECT	SUBJECT	SUBJECT	SUBJECT
49N	AKQ							
	<sup>5</sup> K H A B A R O V \$	<sup>10</sup> K			<sup>15</sup> P R A B A B L Y			<sup>20</sup>
	<sup>25</sup> R A I L R O A D	<sup>30</sup> \$		<sup>35</sup> T A T I O N				<sup>40</sup>
	<sup>45</sup>	<sup>50</sup>						

25X1C

DATE OF PHOTO	TYPE	QUALITY	CLASS	NO. OF CARD
	4	2	3	1

Approved For Release 2000/08/14 : CIA-RDP78-05867A000200700027-2 PHOTO ANALYSIS REPORT

PHOTO NO. **20020** LOT NO. **30** MAP REFERENCE **25X1C** LATITUDE **15** LONGITUDE **105**  
**Approved For Release 2000/08/14 : CIA-RDP78-05867A000200760027-2**

COUNTRY **USSR / ASIATIC RSFSR / KHABAROVSK KRAY** PROVINCE

AREA NO	SUBJECT	SUBJECT	SUBJECT	SUBJECT	SUBJECT	SUBJECT	SUBJECT	SUBJECT	SUBJECT
<b>49N</b>	<b>AKC</b>	<b>AGI</b>	<b>.C32</b>						
<b>K H A B</b>	<b>A R</b>	<b>Q V</b>	<b>\$ K</b>		<b>B U</b>	<b>\$ \$</b>	<b>E \$</b>		<b>A</b>
<b>L O N G</b>	<b>\$ T R E</b>	<b>E T</b>			<b>C Q N</b>	<b>\$ T R</b>			<b>A</b>
<b>Q F</b>	<b>B L D G</b>	<b>T Q</b>	<b>R</b>						

**25X1C**

DATE OF PHOTO	TYPE	QUALITY	CLASS	NO. OF CARDS
	<b>4</b>	<b>2</b>	<b>3</b>	<b>2</b>







Approved For Release 2000/08/14 : CIA-RDP78-05867A0002007000276E

PHOTO NO:	LOG NO:	MAP REFERENCE:	LATITUDE:	LONGITUDE:
COUNTRY:	PROVINCE:			
USSR / ASIATIC RSFSR	KHABAROVSK KRAY			
AREA NO:	SUBJECT:	SUBJECT:	SUBJECT:	SUBJECT:
49N	CG4			
K H A B A R O V S K	10		P E O P L E	20
L O N G	25	F I D E W A L K	35	I N F R O
N T	45	S T O R E S	50	

25X1C

DATE OF PHOTO	TYPE	QUALITY	CLASS	NO. OF CARDS
	4	2	3	1



PHOTO NO. **25849** **Approved For Release 2000/08/14 : CIA-RDP78-05867A000200700027-2**

COUNTRY **USSR / ASIATIC R** PROVINCE **KHABAROVSK KRAY**

AREA NO.	SUBJECT	SUBJECT	SUBJECT	SUBJECT	SUBJECT	SUBJECT	SUBJECT	SUBJECT
<b>49N</b>	<b>C26</b>	<b>C48</b>						
<b>K H A B A R O V S K</b>	<b>5</b>		<b>10</b>		<b>P A R K</b>	<b>15</b>	<b>I N</b>	<b>20</b>
<b>F G</b>	<b>25</b>	<b>T O P</b>	<b>30</b>	<b>F</b>	<b>B U I L D I N G</b>	<b>35</b>	<b>40</b>	<b>40</b>
<b>I N</b>	<b>45</b>	<b>B G</b>	<b>50</b>					

25X1C

DATE OF PHOTO	TYPE	QUALITY	CLASS	NO. OF CARDS
	<b>4</b>	<b>2</b>	<b>3</b>	<b>2</b>

CLASSIFICATION **CONF** CAPTIONED BY **CK**  
**Approved For Release 2000/08/14 : CIA-RDP78-05867A000200700027-2**  
 PHOTO ANALYSIS REPORT **45** GPO 918791

PHOTO NO. **200618** LOC NO. **20** MAP REFERENCE **78-05867A000200700027-2** LATITUDE **49N** LONGITUDE **109E**

COUNTRY **USSR / ASIATIC REPUBLIC / KHABAROVSK KRAI** PROVINCE

AREA NO	SUBJECT	SUBJECT	SUBJECT	SUBJECT	SUBJECT	SUBJECT	SUBJECT	SUBJECT
<b>49N</b>	<b>C2G</b>							
<b>K H A B</b>	<b>A R O V E</b>	<b>K</b>				<b>B U I L D I N G</b>		
<b>ANT</b>	<b>T A L I N</b>					<b>S Q U A R E</b>		

25X1C

DATE OF PHOTO	TYPE	QUALITY	CLASS	NO. OF CARDS
	<b>4</b>	<b>3</b>	<b>3</b>	<b>1</b>

CLASSIFICATION **Approved For Release 2000/08/14 CIA-RDP78-05867A000200700027-2** CAPTIONED BY

Approved For Release 2000/08/14 : CIA-RDP78-05867A000200700027-2

PHOTO NO	Approved For Release 2000/08/14 : CIA-RDP78-05867A000200700027-2				LONGITUDE					
COUNTRY	USSR / ASIATIC RSFSR / KHABAROVSK KRA.									
AREA NO	49N		D36		CSD					
K H A B A R O V S K R E C R E A T I O N A L A R E A A L O W G A M U R R I V E R										
25X1C										
DATE OF PHOTO		TYPE	QUALITY	CLASS	NO. OF CARDS					
		4	2	3	2					
CLASSIFICATION				CAPTIONED BY						
Approved For Release 2000/08/14 : CIA-RDP78-05867A000200700027-2										
PHOTO ANALYSIS REPORT										

GPO 915781

PHOTO NO. 2887-1  
 Approved For Release 2000/08/14 : CIA-RDP78-05867A000200700027-2

COUNTRY USSR/ASIATIC RSFSR/KHABAROVSK KRAY PROVINCE

AREA NO 49N SUBJECT D30

A M U R <sup>5</sup> R I V E R <sup>10</sup> N E A R <sup>15</sup> V A L <sup>20</sup>

C H A Y E V K A <sup>25</sup> A T <sup>30</sup> 4 8 <sup>35</sup> 3 <sup>40</sup> 5 N <sup>40</sup>

E 1 3 <sup>45</sup> 4 <sup>50</sup> 3 1 <sup>55</sup> E

VILLAGE OF

(48 35 N 134 31 E)

25X1C

DATE OF PHOTO	TYPE	QUALITY	CLASS	NO. OF CARDS
	4	2	3	1

CLASSIFICATION CONF CAPTIONED BY Approved For Release 2000/08/14 : CIA-RDP78-05867A000200700027-2

Approved For Release 2000/08/14 : CIA-RDP78-05867A000200700027-2

PHOTO NO.	LOT NO.	MAP REFERENCE	LATITUDE	LONGITUDE
USSR / ASIATIC RSFSR / KHABAROVSK KRAY				
COUNTRY	PROVINCE			
AREA NO.	SUBJECT	SUBJECT	SUBJECT	SUBJECT
49N	C46	D1B		
M	5	10	15	20
Q	N	U	M	E
N	U	M	E	N
T	25	30	35	40
T	I	S	A	N
L	45	50		
L				

→ LOCATED BETWEEN KHABAROVSK AND KOMSOMOLSK

25X1C

DATE OF PHOTO	TYPE	QUALITY	CLASS	NO. OF CARDS
	4	2	3	2

Approved For Release 2000/08/14 : CIA-RDP78-05867A000200700027-2

PHOTO NO.	LOT NO.	MAP REFERENCE	LATITUDE	LONGITUDE
25841				
COUNTRY	PROVINCE			
USSR / ASIATIC RSFSR / KHABAROVSK KRAY				
AREA NO.	SUBJECT	SUBJECT	SUBJECT	SUBJECT
44N	D36	D17		
CLIFF	ALONG	AMUR	RIVER	
ER	NEAR	UR	TAI	G

25X1C

DATE OF PHOTO	TYPE	QUALITY	CLASS	NO. OF CARDS
	4	2	3	2

CLASSIFICATION: *CONF* CAPTIONED BY: *CK*  
 Approved For Release 2000/08/14 : CIA-RDP78-05867A000200700027-2

Approved For Release 2000/08/14 : CIA-RDP78-05867A000200700027-2


PHOTO NO. 218417, MAP REFERENCE 4057, LATITUDE, LONGITUDE

COUNTRY USSR/ASIANIC REPUBLIC/KHARKOVSK KRAY

AREA NO	SUBJECT	SUBJECT	SUBJECT	SUBJECT	SUBJECT	SUBJECT	SUBJECT	SUBJECT
49N	D36							
BANK	\$	OF		AMUR		R	BET	
KHABAROV	\$	K		AND		KOMS	SO	
MOL	\$	K						

25X1C

DATE OF PHOTO	TYPE	QUALITY	CLASS	NO. OF CARDS
	4	2	3	1



CLASSIFICATION Approved For Release 2000/08/14 : CIA-RDP78-05867A000200700027-2

Approved For Release 2000/08/14 : CIA-RDP78-05867A000200700027-2

PHOTO NO.	MAP REFERENCE	LATITUDE	LONGITUDE
COUNTRY	USSR / ASIATIC RSFSR / KHABAROVSK KRAY		
AREA NO.	SUBJECT	SUBJECT	SUBJECT
49N	AHC		
P	R	O	C
E	S	I	N
G	S	A	L
M	O	N	A
T			
O	K	H	O
T	S	K	
F	I	S	H
I	N	G	
C	O	O	
P	E	R	A
T	I	V	E
ON AMUR RIVER			
BETWEEN KHABAROVSK AND KUMSOMOLSK.			

25X1C

DATE OF PHOTO	TYPE	QUALITY	CLASS	NO. OF CARDS
	4	2	3	1



Approved For Release 2000/08/14 : CIA-RDP78-05867A000200700027-2  
 PHOTO ANALYSIS REPORT



Approved For Release 2000/08/14 : CIA-RDP78-05867A000200700027-2

PHOTO NO. 200700027-2 LOC. NO. 78-31 MAP REFERENCE LATITUDE LONGITUDE

COUNTRY USSR / ASIATIC RSFSR / PROVINCE KHABAROVSK KRAY

AREA NO	SUBJECT	SUBJECT	SUBJECT	SUBJECT	SUBJECT	SUBJECT	SUBJECT	SUBJECT
49N	AHC							
	5		10		15		20	
P	R	O	C	E	S	S	I	N
	25		30		35		40	
	O	K	H	O	T	S	K	
	45		50					
P	E	R	A	T	I	V	E	

ON AMUR RIVER BETWEEN KHABAROVSK AND KOMSOMOLSK.

25X1C

DATE OF PHOTO	TYPE	QUALITY	CLASS	NO. OF CARDS
	4	2	3	1

CLASSIFICATION Approved For Release 2000/08/14 : CIA-RDP78-05867A000200700027-2 CAPTIONED BY PHOTO ANALYSIS REPORT

Approved For Release 2000/08/14 : CIA-RDP78-05867A000200700027-2

PHOTO NO. 290410 K-4037

COUNTRY USSR / ASIATIC RSFSR / KHABAROVSK KRAY PROVINCE

AREA NO. 49N SUBJECT AHD

PACKING CAN & FISH M

ON AT OKHOTSK FISHIN

COOPERATIVE ON AMUR RIVER

BETWEEN KHABAROVSK AND KOMSOMOLSK.

25X1C

DATE OF PHOTO	TYPE	QUALITY	CLASS	NO. OF CARDS
	4	2	3	1

CLASSIFICATION Approved For Release 2000/08/14 : CIA-RDP78-05867A000200700027-2

Approved For Release 2000/08/14 : CIA-RDP78-05867A000200700027-2

PHOTO NO. 7057 LOCATION USSR / ASIATIC RSFSR / KHABAROVSK KRAY MAP REFERENCE LATITUDE LONGITUDE

COUNTRY USSR / ASIATIC RSFSR / KHABAROVSK KRAY

AREA NO. 49N SUBJECT AHD SUBJECT SUBJECT SUBJECT SUBJECT SUBJECT SUBJECT SUBJECT

CANNING <sup>5</sup> § <sup>10</sup> ALMON <sup>15</sup> CAVIA <sup>20</sup>

RAT <sup>25</sup> OKHOTSK <sup>30</sup> FISHING <sup>35</sup> IN <sup>40</sup>

COOPERATIVE <sup>45</sup> IN AMUR RIVER <sup>50</sup>

BETWEEN KHABAROVSK AND KOMSOMOLSK.

25X1C

DATE OF PHOTO	TYPE	QUALITY	CLASS	NO. OF CARDS
		4	2	3
				1

CLASSIFICATION CONF CAPTIONED BY CK

Approved For Release 2000/08/14 : CIA-RDP78-05867A000200700027-2

Approved For Release 2000/08/14 : CIA-RDP78-05867A000200700027-2

PHOTO NO.	208430	LOT NO.		MAP REFERENCE		LATITUDE		LONGITUDE	
COUNTRY	USSR/ASIATIC RSFSR/KHABAROVSK KRAY								
AREA NO.	49N	SUBJECT	AHC	SUBJECT		SUBJECT		SUBJECT	
	K I R O V			F I S H I N G				C O O P E R	
	A T I V E			C A T C H I N G				S T U R S	
	E O N								

IN AMUR RIVER BETWEEN KHABAROVSK AND KOMSOMOLSK.

25X1C

DATE OF PHOTO	TYPE	QUALITY	CLASS	NO. OF CARDS
	4	2	3	1



CLASSIFICATION: CONF  
 CAPTIONED BY: SK  
 Approved For Release 2000/08/14 : CIA-RDP78-05867A000200700027-2



Approved For Release 2000/08/14 : CIA-RDP78-05867A000200700027-2

PHOTO NO. 200433  
 COORDINATE NO. K-7034  
 MAP REFERENCE  
 LATITUDE  
 LONGITUDE


COUNTRY USSR/ASIATIC RSFSR/KHABAROVSK KRAY PROVINCE

AREA NO 49N SUBJECT D36 SUBJECT AM7 SUBJECT SUBJECT SUBJECT SUBJECT SUBJECT SUBJECT

AQUA - GLIDER DELIVER \$  
 MAIL TO NANAY VILLA  
 GE

25X1C

DATE OF PHOTO	TYPE	QUALITY	CLASS	NO. OF CARDS
	4	2	3	2



CLASSIFICATION CONF CAPTIONED BY CK

Approved For Release 2000/08/14 : CIA-RDP78-05867A000200700027-2

Approved For Release 2000/08/14 : CIA-RDP78-05867A000200700027-2

PHOTO NO. 200420 MAP REFERENCE 4057 LATITUDE LONGITUDE

COUNTRY USSR/ASIATIC RSFSR/KHABAROVSK KRAY PROVINCE

AREA NO	SUBJECT	SUBJECT	SUBJECT	SUBJECT	SUBJECT	SUBJECT	SUBJECT	SUBJECT
49N	C5D							
N	A	N	A	Y	P	O	P	L
A	Y	I	N	G	F	E	N	C
I	T	H	\$	T	I	C	K	\$

25X1C

DATE OF PHOTO	TYPE	QUALITY	CLASS	NO. OF CARDS
	4	2	3	1



PHOTO NO. **Approved For Release 2000/08/14 : CIA-RDP78-05867A000200700027-2**

COUNTRY **USSR/ASIATIC RSFSR/KHABAROVSK KRAY** PROVINCE

AREA NO **49N** SUBJECT

0	N	E	5	N	A	N	A	Y	10	M	A	N	15	P	L	A	Y	I	N	20
G		W	R	E	25	Φ	T	L	I	N	G	30	G	A	M	E	35			40
I	L	D	1	45	N	G		I	N	50	B	G								

25X1C

DATE OF PHOTO	TYPE	QUALITY	CLASS	NO. OF CARDS
	4	2	3	1

CLASSIFICATION **Approved For Release 2000/08/14 : CIA-RDP78-05867A000200700027-2** CAPTIONED BY



PHOTO NO. **298425** **Approved For Release 2000/08/14 : CIA-RDP78-05867A000200700027-2 E**

COUNTRY **VSSR/ASIATIC RSFSR/KHABAROVSK KRAY**

AREA NO	SUBJECT	SUBJECT	SUBJECT	SUBJECT	SUBJECT	SUBJECT	SUBJECT	SUBJECT
49N	D36	AL6	ALB					
K O M B	5 O M O L	10 K	-	15 N A	-	20 A M U R		
T U G	25 E	30 V E S	35 S E L	40 A P P R O A C				
H I N G	45 C I T Y							

25X1C

DATE OF PHOTO	TYPE	QUALITY	CLASS	NO. OF CARDS
	4	2	3	3

CLASSIFICATION **CONF** CAPTIONED BY **CK**  
**Approved For Release 2000/08/14 : CIA-RDP78-05867A000200700027-2**  
 FORM NO. 174 USE PREVIOUS EDITIONS PHOTO ANALYSIS REPORT GPO 915781

PHOTO NO. **Approved For Release 2000/08/14 : CIA-RDP78-05867A000200700027-2 E**  
2.000 5.000 K-9857 C 50 35 1000200700027-2 E

COUNTRY **USSR/ASIATIC RSFSR/KHABAROVSK KRAY** PROVINCE

AREA NO	SUBJECT	SUBJECT	SUBJECT	SUBJECT	SUBJECT	SUBJECT	SUBJECT	SUBJECT
<b>49N</b>	<b>C32</b>							
<b>K O M S O M O L S K</b>								
<b>A P A R T M E N T</b>								
<b>C H I L D R E N</b>								

**- N A - A M U R**  
**B U I L D I N G S**  
**F G**

25X1C

DATE OF PHOTO	TYPE	QUALITY	CLASS	NO. OF CARDS
	<b>4</b>	<b>2</b>	<b>3</b>	<b>1</b>

CLASSIFICATION **Approved For Release 2000/08/14 : CIA-RDP78-05867A000200700027-2**  
1 Apr 78 USE PREVIOUS EDITIONS PHOTO ANALYSIS REPORT GPO 518731

PHOTO NO. **25X1C** Approved For Release 2000/08/14 : CIA-RDP78-05867A000200700027-2

COUNTRY **USSR/ASIATIC RSFSR/ KHABAROVSK KRAY**

AREA NO	SUBJECT	SUBJECT	SUBJECT	SUBJECT	SUBJECT	SUBJECT	SUBJECT	SUBJECT	SUBJECT
49N	C2C								
K	Q	M	Q	M	Q	L	Q	K	-
E	X	T	E	R	I	G	R	Q	F
E	A	T	E	R					

25X1C

DATE OF PHOTO	TYPE	QUALITY	CLASS	NO. OF CARDS
	4	2	3	1

CLASSIFICATION **CONF** CAPTIONED BY **CK**  
 Approved For Release 2000/08/14 : CIA-RDP78-05867A000200700027-2  
 PHOTO ANALYSIS REPORT



Approved For Release 2000/08/14 : CIA-RDP78-05867A000200700027-2

PHOTO NO: 298428 REFERENCE: K-4057 LATITUDE: 52°35' LONGITUDE: 130°27'25"

COUNTRY: USSR/ASIATIC RSFSR PROVINCE: KHABAROVSK KRAY

AREA NO	SUBJECT	SUBJECT	SUBJECT	SUBJECT	SUBJECT	SUBJECT	SUBJECT	SUBJECT
44N	CG2							
K	Q	M	Q	M	Q	L	Q	K - N A - A M U R
V	A	R	Q	U	Q	B	U	L D I N G S I N
C	I	T	Y					

25X1C

DATE OF PHOTO	TYPE	QUALITY	CLASS	NO. OF CARDS
	4	2	3	1

CLASSIFICATION: CONF CAPTIONED BY: EX  
 Approved For Release 2000/08/14 : CIA-RDP78-05867A000200700027-2  
 PHOTO ANALYSIS REPORT GPO 316781

Approved For Release 2000/08/14 : CIA-RDP78-05867A000200700027-2

PHOTO NO. 2404110 MAP REFERENCE 40297 LATTITUDE 49N LONGITUDE 100E

COUNTRY USSR/ASIANIC PROVINCE

AREA NO. 49N SUBJECT CG2

K O M F O M O L B K - N A - A M U R

V A B I O U F B U I L D I N G S , N

C I T Y

25X1C

DATE OF PHOTO	TYPE	QUALITY	CLASS	NO. OF CARDS
	4	2	3	1

CLASSIFICATION CONF CAPTIONED BY EK

Approved For Release 2000/08/14 : CIA-RDP78-05867A000200700027-2

Approved For Release 2000/08/14 : CIA-RDP78-05867A000200700027-2

PHOTO NO

COUNTRY

USSR/ ASIATIC RSFSR/ KHABAROVSK KRAY

AREA NO

49N

SUBJECT

A66

SUBJECT

C32

SUBJECT

SUBJECT

SUBJECT

SUBJECT

SUBJECT

SUBJECT

K	Q	M	Q	M	Q	L	\$	K	-	N	A	-	A	M	U	R	
L	A	Y	I	N	G			B	R	I	C	K	\$	I	N	F	G
B	U	I	L	D	I	N	G	\$									

25X1C

DATE OF PHOTO	TYPE	QUALITY	CLASS	NO. OF CARDS
	4	2	3	2

CLASSIFICATION

CAPTIONED BY

Approved For Release 2000/08/14 : CIA-RDP78-05867A000200700027-2

FORM NO. 7A

USE PREVIOUS EDITIONS

PHOTO ANALYSIS REPORT

GPO 918791

PHOTO NO. **208432** APPROVED FOR RELEASE 2000/08/14 REFERENCE NO. **K-9059** LATITUDE **50 38 W** LONGITUDE **75 32 E** CIA-RDP78-05867A000200700027-2

COUNTRY **USSR / ASIATIC RSFSR / KHABAROVSK KRAY**

AREA NO.	SUBJECT	SUBJECT	SUBJECT	SUBJECT	SUBJECT	SUBJECT	SUBJECT	SUBJECT
<b>49N</b>	<b>AG1</b>	<b>C32</b>						
<b>K O M S</b>	<b>2</b>	<b>M &amp; L</b>	<b>8</b>	<b>10</b>	<b>K - N A -</b>	<b>15</b>	<b>A M U R</b>	<b>20</b>
<b>C O N S</b>	<b>25</b>	<b>T R</b>	<b>2</b>	<b>30</b>	<b>F B L D G</b>	<b>35</b>	<b>B U I L</b>	<b>40</b>
<b>D I N G</b>	<b>45</b>	<b>4</b>	<b>T O</b>	<b>50</b>	<b>R</b>			

25X1C

DATE OF PHOTO	TYPE	QUALITY	CLASS	NO. OF CARDS
		<b>4</b>	<b>2</b>	<b>3</b>
				<b>2</b>



Approved For Release 2000/08/14 : CIA-RDP78-05867A000200700027-2

PHOTO NO. LOT NO. MAP REFERENCE LATITUDE LONGITUDE

COUNTRY USSR/ASIATIC RSFSR PROVINCE USSR KRAT

AREA NO. 49N SUBJECT A9F

K & M ↓ 5 & M ↓ L 10 K - N A - 15 A M U R 20


Q P E N 25 H E A R T H 30 F U R N A C E 40

A T 45 T E E L 50 P I L A N T

↓  
AMUR

25X1C

DATE OF PHOTO	TYPE	QUALITY	CLASS	NO. OF CARDS
	4	2	3	



CLASSIFICATION CAPTIONED BY

Approved For Release 2000/08/14 : CIA-RDP78-05867A000200700027-2